

Planning Commission Staff Report

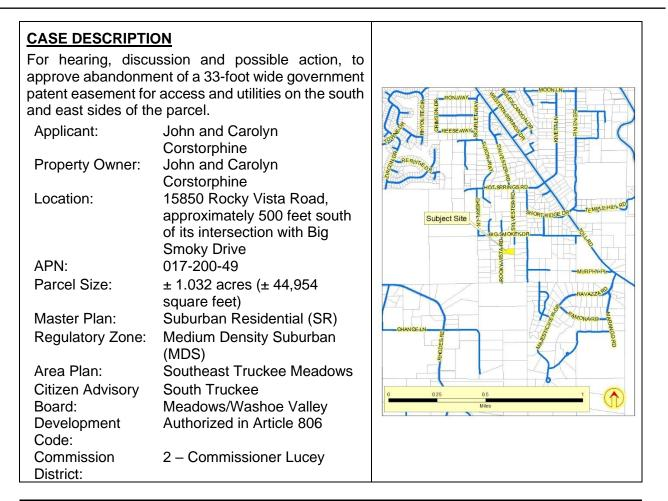
Meeting Date: March 2, 2021

Agenda Item: 8A

ABANDONMENT CASE NUMBER: WAB21-0001 (Corstorphine Abandonment)

BRIEF SUMMARY OF REQUEST: Abandonment of a 33-foot wide government patent easement for access and utilities on the south and east sides of the parcel.

STAFF PLANNER: Roger Pelham, 775.328.3622, rpelham@washoecounty.us



STAFF RECOMMENDATION

APPROVE

APPROVE WITH CONDITIONS

DENY

POSSIBLE MOTION

I move that, after giving reasoned consideration to the information contained in the staff report and information received during the public hearing, the Washoe County Planning Commission approve, with the conditions included as Exhibit A to this matter, Abandonment Case Number WAB21-0001 for John and Carolyn Corstorphine, having made all three findings in accordance with Washoe County Code Section 110.806.20.

(Motion with Findings on Page 6)

Staff Report Contents

Abandonment Definition	2
Site Plan	3
Project Evaluation	4
South Truckee Meadows / Washoe Valley Citizen Advisory Board (STM/WV CAB)	4
Reviewing Agencies	4
Recommendation	5
Motion	6
Appeal Process	6

Exhibits Contents

Conditions of Approval	Exhibit A
Agency Comments	Exhibit B
Public Notice	Exhibit C
Project Application	Exhibit D

Abandonment Definition

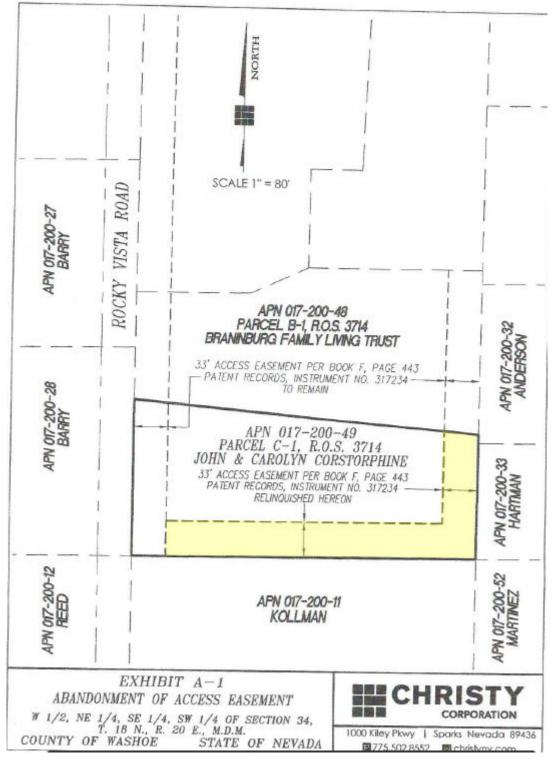
The purpose of an abandonment is to allow for the vacation or abandonment of easements or streets. If the Planning Commission grants an approval of the abandonment, that approval is subject to conditions of approval. Conditions of approval are requirements that need to be completed prior to the recordation of the <u>Resolution and Order of Abandonment</u>.

The <u>Resolution and Order of Abandonment</u> is the legal record, prepared by the Engineering and Capital Projects Division which is recorded to complete the abandonment process. The Engineering and Capital Projects Division completes a technical review of the legal description, exhibit maps and any new easements, submitted by the applicant's surveyor, that are required by the conditions of approval. When the Engineering and Capital Projects Division is satisfied that all conditions of approval have been met, then the Engineering and Capital Projects Division will record the <u>Resolution and Order of Abandonment</u> with the County Recorder. The abandonment is complete upon the recordation of the <u>Resolution and Order of Abandonment</u> with the County Recorder.

The conditions of approval for Abandonment Case Number WAB21-0001 are attached to this staff report and will be included with the Action Order if granted approval.

- All conditions of approval are required to be completed before the abandonment can be recorded and finalized.
- The abandonment will be effective after the approval of a <u>Resolution and Order of</u> <u>Abandonment</u> by the Engineering and Capital Projects Division and after the recordation of the <u>Resolution and Order of Abandonment</u> by the County Recorder.

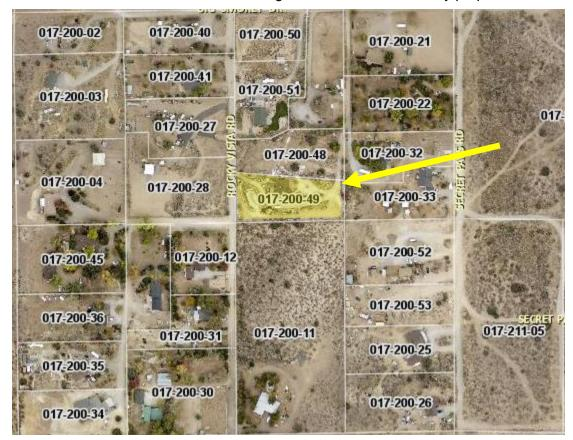
The area subject to this abandonment has a regulatory zone designation of Medium Density Suburban, as do all surrounding parcels of land. The front and rear yard setbacks are 20 ft and the side setbacks are 8 ft.



Site Plan

Project Evaluation

The applicant is requesting to abandon a 33-foot wide government patent easement for access and utilities. Like many government home tracts of land easements were established on all sides of the parcels of land, as it was not known at that time where the most efficient locations for roads might be. In the intervening decades roads have been established that provide access to all parcels of land. Because roads are now established, the remainder of the easements are not needed. For this reason, there will be no change to access to or from any properties.



As can be seen in the photo above, all surrounding parcels of land have access by means of Rocky Vista Road and / or Secret Pass Road.

South Truckee Meadows / Washoe Valley Citizen Advisory Board (STM/WV CAB)

Abandonment applications are not forwarded to CABs for review, as they are typically only of interest to adjacent property owners.

Reviewing Agencies

The following agencies received a copy of the project application for review and evaluation.

- Nevada Department of Transportation
- Washoe County Community Services Department
 - Engineering and Capitol Projects
 - Planning and Building Division
 - Regional Parks and Open Spaces
- Washoe County Health District
 - Vector-Borne Diseases Program

- Emergency Medical Services
- Air Quality Management
- Washoe County Sheriff
- Truckee Meadows Fire Protection District
- Regional Transportation Commission
- Washoe-Storey Conservation District

Two of the above-listed agencies/departments provided feedback and/or recommended conditions of approval in response to their evaluation of the project application. A **summary** of each agency's comments and/or recommended conditions of approval and their contact information is provided. The conditions of approval document is attached to this staff report and will be included with the action order if the Planning Commission approves the requested abandonment.

• <u>Washoe County Planning and Building Division</u> addressed the requirements for recordation of the order of abandonment.

Contact: Roger Pelham, rpelham@washoecounty.us, 775-328-3622

• <u>Washoe County Engineering Division</u> addressed access easements, utility easements, and legal descriptions of proposed new easements.

Contact: Leo Vesely, lvesely@washoecounty.us, 775-328-2041

Staff Comment on Required Findings

WCC Section 110.806.20 requires that all of the following findings be made to the satisfaction of the Washoe County Planning Commission before granting approval of the abandonment request. Staff has completed an analysis of the application and has determined that the proposal is in compliance with the required findings as follows.

1. Master Plan. The abandonment or vacation is consistent with the policies, action programs, standards and maps of the Master Plan and the Southeast Truckee Meadows Area Plan.

<u>Staff Comments</u>: The abandonment is consistent with the policies, action programs, standards, and maps of the Master Plan and the Southeast Truckee Meadows Area Plan.

2. No Detriment. The abandonment or vacation does not result in a material injury to the public.

<u>Staff Comments</u>: The proposed vacation does not result in material injury to the public. Roads have been established on adjacent, existing easements.

3. Existing Easements. Existing public utility easements in the area to be abandoned or vacated can be reasonably relocated to provide similar or enhanced service.

<u>Staff Comments</u>: Public utilities can be reasonably located on adjacent easements to provide similar or enhanced service.

Recommendation

After a thorough analysis and review, Abandonment Case Number WAB21-0001 is being recommended for approval with conditions. Staff offers the following motion for the Commission's consideration.

<u>Motion</u>

I move that, after giving reasoned consideration to the information contained in the staff report and information received during the public hearing, the Washoe County Planning Commission approve, with the conditions included as Exhibit A to this matter, Abandonment Case Number WAB21-0001 for John and Carolyn Corstorphine, having made all three findings in accordance with Washoe County Code Section 110.806.20.

- 1. <u>Master Plan</u>. The abandonment or vacation is consistent with the policies, action programs, standards and maps of the Master Plan and the Southeast Truckee Meadows Area Plan; and
- 2. <u>No Detriment</u>. The abandonment or vacation does not result in a material injury to the public; and
- 3. <u>Existing Easements</u>. Existing public utility easements in the area to be abandoned or vacated can be reasonably relocated to provide similar or enhanced service.

Appeal Process

Planning Commission action will be effective 10 calendar days after the written decision is filed with the Secretary to the Planning Commission and mailed to the applicant(s), unless the action is appealed to the Washoe County Board of County Commissioners, in which case the outcome of the appeal shall be determined by the Washoe County Board of County Commissioners. Any appeal must be filed in writing with the Planning and Building Division within 10 calendar days from the date the written decision is filed with the Secretary to the Planning Commission and mailed to the applicant(s).

Applicant:	John and Carolyn Corstorphine, 15850 Rocky Vista Road, Reno, NV 89521
Representatives:	Rubicon Design Group, Attn: Derek Wilson, 1985 Chimney Rock Trail, Reno, NV 89523



Conditions of Approval

Abandonment Case Number WAB21-0001

The project approved under Abandonment Case Number WAB21-0001 shall be carried out in accordance with the conditions of approval granted by the Planning Commission on March 2, 2021. Conditions of approval are requirements placed on a permit or development by each reviewing agency. These conditions of approval may require submittal of documents, applications, fees, inspections, amendments to plans, and more. These conditions do not relieve the applicant of the obligation to obtain any other approvals and licenses from relevant authorities required under any other act or to abide by all other generally applicable Codes, and neither these conditions nor the approval by the County of this project/use override or negate any other applicable restrictions on uses or development on the property. Furthermore, to the extent that Washoe County does not own the easements in question, it cannot abandon them. Therefore, this request is in effect a "quitclaim" by the County of whatever interest it might have in the easements in favor of the owners who applied for the abandonment. Nothing in this abandonment should be construed as an assertion by the County of ownership over the easements in question. To the extent other property owners nearby or other entities might have any ownership interests in these easements, this abandonment does not affect those interests and the property owners associated with this abandonment are responsible for utilizing whatever legal mechanisms are necessary to address those interests on their own.

<u>Unless otherwise specified</u>, all conditions related to the approval of this Abandonment shall be met prior to recordation of the <u>Resolution and Order of Abandonment</u>. Prior to recordation of the <u>Resolution and Order of Abandonment</u>, each agency shall determine when compliance of their specific conditions is met by the applicant as set forth in the Conditions of Approval. All agreements, easements, or other documentation required by these conditions shall have a copy filed with the County Engineer and the Community Services Department – Planning and Building Division.

Compliance with the conditions of approval related to this abandonment is the responsibility of the applicant, his/her successor in interest, and all owners, assignees, and occupants of the property and their successors in interest. All conditions of approval must be met prior to the Engineering and Capital Projects Division recording the required <u>Resolution and Order of Abandonment</u>.

For the purpose of conditions imposed by Washoe County, "may" is permissive and "shall" or "must" is mandatory.

- All conditions of approval are required to be completed before the Abandonment can be recorded and finalized.
- The abandonment will be effective after the approval of a <u>Resolution and Order of</u> <u>Abandonment</u> by the Engineering and Capital Projects Division and after the recordation of the <u>Resolution and Order of Abandonment</u> by the County Recorder.

FOLLOWING ARE CONDITIONS OF APPROVAL REQUIRED BY THE REVIEWING AGENCIES. EACH CONDITION MUST BE MET TO THE SATISFACTION OF THE ISSUING AGENCY.

Washoe County Planning and Building Division

1. The following conditions are requirements of CSD – Planning and Building Division, which shall be responsible for determining compliance with these conditions.

Contact Name – Roger Pelham, MPA, Senior Planner, 775.328.3622, <u>rpelham@washoecounty.us</u>

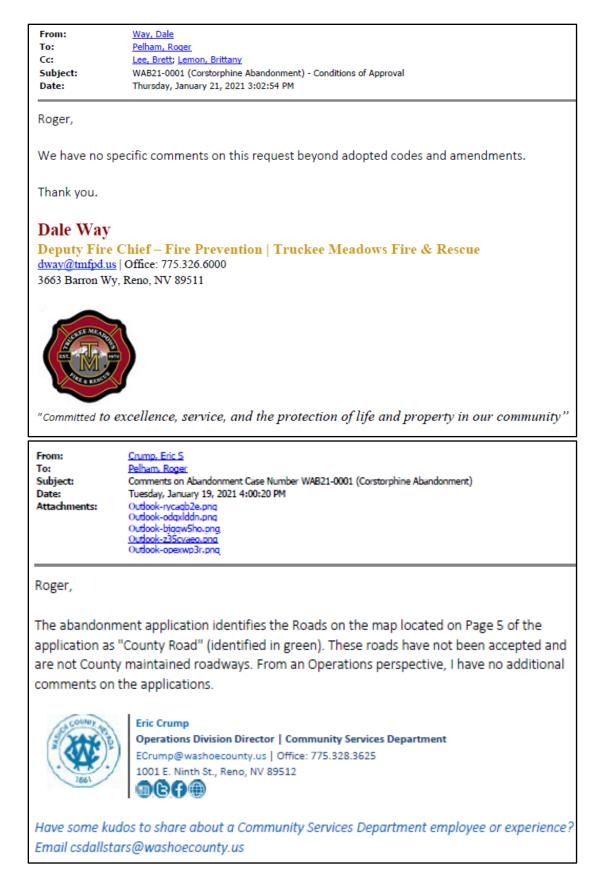
- a. The applicant shall attach a copy of the action order approving this project to all permits and applications (including building permits) applied for as part of this abandonment.
- b. The applicant shall demonstrate substantial conformance to the plans approved as part of this abandonment action. The County Engineer shall determine compliance with this condition.
- c. Prior to the recordation of the <u>Resolution and Order of Abandonment</u>, the applicant shall submit to the County Engineer for review and approval a description prepared by a Nevada licensed land surveyor of the offer of dedication to be abandoned and any required replacement private access.
- d. The applicant shall comply with all conditions necessary to effect the <u>Resolution and</u> <u>Order of Abandonment</u> within two (2) years from the date of the action by the Washoe County Planning Commission or this conditional abandonment will be null and void.
- e. This Abandonment will be effective upon recordation of the <u>Resolution and Order of</u> <u>Abandonment</u> by the County Recorder.

Washoe County Engineering and Capital Projects

2. The following conditions are requirements of Engineering and Capital Projects, which shall be responsible for determining compliance with these conditions.

- a. Prior to recordation of the <u>Resolution and Order of Abandonment</u>, the applicant shall submit legal descriptions and exhibit maps for the areas of abandonment, any new easements and any easement reservations that are required, to the Engineering and Capital Projects Division for review and approval. Legal descriptions and exhibit maps shall be prepared by a Nevada professional land surveyor.
- b. Retention or relocation of all public utility easements is required to the satisfaction of and at no expense to Washoe County or the existing public utilities that originally accepted and approved said easements, as well as any other public utilities now in existence that currently utilize said easements. Said relocations shall be evidenced by the recordation of properly executed documents reflecting the grant of new easements (if required) to said public utilities and the relinquishment by said public utilities of their former easements.

*** End of Conditions ***



Page 1 of 6

 From:
 Gil. Donald

 To:
 Pelham. Roger

 Subject:
 FW: January Agency Review Memo I

 Date:
 Thursday, January 21, 2021 10:50:04 AM

 Attachments:
 January Agency Review Memo Lpdf image001.pnq image002.png image003.png image005.png

 Importance:
 High

Roger,

The Washoe County Sheriff's Office Patrol Division does not have any issues or concerns with Items #1 and #2.

Thank you,

Don

Don Gil

Captain – Patrol Division 911 Parr Blvd. Reno, NV 89512 Desk: 775-328-3354 Email: <u>dgil@washoecounty.us</u> Web: <u>www.WashoeSheriff.com</u>

Re 77	365 Corpotate Blvd. enoNV 89502 75 857-8500 ext. 131 swadaconservation.co	Washoe-Storey Conservation Distric	Bret Tyler Chairmen Jim Shaffer Treasurer Cathy Canfield Storey app Jean Herman Washoe app
Jan	nuary 25, 2021		
Wa	ashoe County Cor	mmunity Services Department	
C/0	O Roger Pelham,	Senior Planner	
100	01 E Ninth Street	t, Bldg. A	
Rer	eno, NV 89512		
R: V	WAB21-0001 Cor	rstorphine Abandonment	
Dea	ear Roger,		
	reviewing the 33 mments for this a	3-foot-wide government patent easement, the Consen abandonment.	vation District has no
	ank you for provi sources.	iding us the opportunity to review the project that ma	y have impacts on our natural
Sin	ncerely,		
Tyl	ler-Shaffer		

Page 2 of 6

From: To: Subject: Date:	<u>Rosa, Genine</u> <u>Pelham, Roger</u> Jan Agency Review AQ Comments Friday, January 22, 2021 3:32:31 PM
	t Case Number WAB20-0005 (Stoler Family Trust Abandonment) bance greater than 1 acre will require a dust control permit.
	t Case Number WAB21-0001 (Corstorphine Abandonment) bance greater than 1 acre will require a dust control permit.
	gineer II Air Quality Management Division Washoe County Health District <u>unty.us</u> O: (775) 784-7204 1001 E. Ninth St., Bldg. B, Reno, NV 89512
*My schedule is 4	x 10's M-Th 7-5:30 off on Fridays.
www.OurCleanAir.	
WASHOE C HEALTH DI ENHANCING QUA	ISTRICT

Page **3** of **6**

DocuSign Envelope ID:	54E73A7A-FA4A-4E6B-9ADD-E23C795CAA3C
	STATE OF NEVADA DEPARTMENT OF TRANSPORTATION 1263 S. Stewart Street Carson City, Nevada 89712
STEVE SISOLAK Governor	KRISTINA L. SWALLOW, P.E., Director
	January 27, 2021
Plann 1001 Reno	oe County Community Services Department ing and Building Division East 9 th Street , NV 89512 tion: Roger Pelham, Senior Planner
RE: A	bandonment Cases WAB20-0005 and WAB21-0001
Dear	Mr. Pelham,
applic	da Department of Transportation (NDOT) staff have reviewed the following ations tentatively scheduled to be reviewed by the Washoe County Planning nission:
1.	Abandonment Case Number WAB20-0005 (Stoler Family Trust Abandonment) – For possible action, hearing, and discussion to approve abandonment of 33-foot wide government patent easements for access and utilities on the north side of two parcels of land and the west side of one parcel of land.
2.	Abandonment Case Number WAB21-0001 (Corstorphine Abandonment) – For possible action, hearing, and discussion to approve abandonment of a 33-foot wide government patent easement for access and utilities on the south and east sides of the parcel.
Upon	review, NDOT does not have any comments on either abandonment request.
incorp	c you for the opportunity to review these applications. NDOT reserves the right to porate further changes and/or comments as these applications and design reviews ess. Should you have any questions, please contact Alex Wolfson at (775) 834-8365.
Since	rely,
	icusigned by: Lex Wolfson
	80C68AB3244A2
Alex V Traffic	Volfson, PE, PTOE c Engineer f District II
Cc:	Mike Fuess, PE, PTOE – NDOT District Engineer File

Page 4 of 6



WASHOE COUNTY OMMUNITY SERVICES DEPARTMENT Engineering and Capital Projects 1001 EAST 9TH STREET PO BOX 11130 RENO, NEVADA 89520-0027 PHONE (775) 328-3600 FAX (775) 328-3699

- Date: January 25, 2021
- To: Roger Pelham, Senior Planner, Planning and Building Division
- From: Leo Vesely, P.E., Engineering and Capitol Projects Division
- Re: Abandonment Case WAB21-0001 Corstorphine Abandonment APN 017-200-49

GENERAL PROJECT DISCUSSION

Washoe County Engineering and Capital Project staff has reviewed the above referenced application. The application is for the abandonment of a 33-foot wide government patent easement for access and utilities on the south and east sides of the parcel. The Engineering and Capital Projects Division recommends approval with the following comments and conditions of approval which supplement applicable County Code and are based upon our review of the application prepared by the Rubicon Design Group. The County Engineer shall determine compliance with all the following conditions of approval.

For questions related to sections below, please see the contact name provided.

GENERAL CONDITIONS

Contact Information: Leo Vesely, P.E. (775) 328-2313

- Prior to recordation of the Order of Abandonment, the applicant shall submit legal descriptions and exhibit maps for the areas of abandonment, any new easements and any easement reservations that are required, to the Engineering and Capital Projects Division for review and approval. Legal descriptions and exhibit maps shall be prepared by a Nevada professional land surveyor.
- 2. Retention or relocation of all public utility easements is required to the satisfaction of and at no expense to Washoe County or the existing public utilities that originally accepted and approved said easements, as well as any other public utilities now in existence that currently utilize said easements. Said relocations shall be evidenced by the recordation of properly executed documents reflecting the grant of new easements (if required) to said public utilities and the relinquishment by said public utilities of their former easements.
- The applicant shall comply with conditions necessary to effect the Resolution and Order of Abandonment within two (2) years from the date of the action by the Planning Commission or this conditional abandonment will be null and void.



Page 5 of 6

Subject: Corstorphine Abandonment – WAB21-0001 Date: January 25, 2021 Page: 2

DRAINAGE (COUNTY CODE 110.416, 110.420, and 110.421) Contact Information: Leo Vesely, P.E. (775) 328-2313

There are no Drainage related comments.

TRAFFIC AND ROADWAY (COUNTY CODE 110.436)

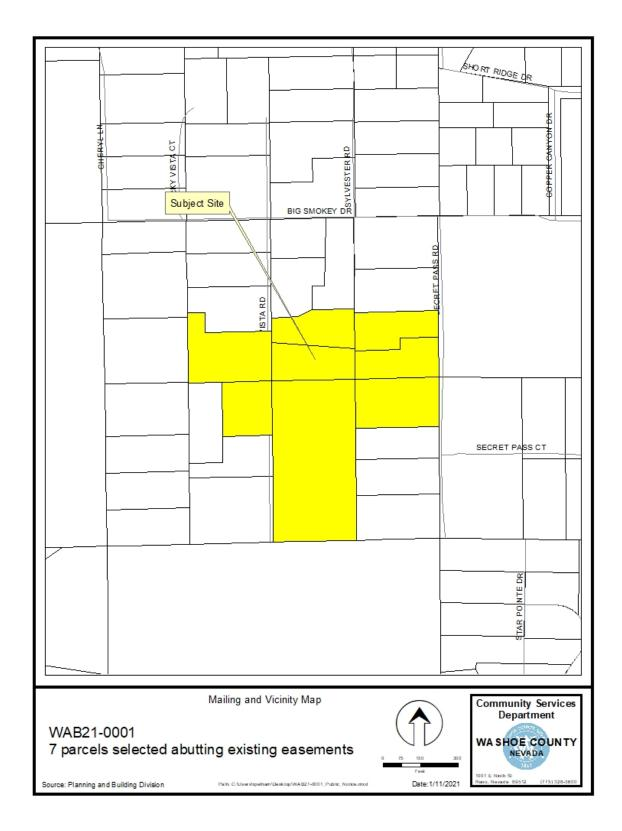
Contact Information: Mitchell Fink (775) 328-2050

There are no Traffic related comments.


UTILITIES (County Code 422 & Sewer Ordinance) Contact Information: Tim Simpson, P.E. (775) 954-4648

There are no utility related conditions of approval.

Page 6 of 6



CORSTORPHINE ABANDONMENT APPLICATION



Prepared by:



January 8, 2021

CORSTORPHINE ABANDONMENT

Prepared for:

John and Carolyn Corstorphine

15850 Rocky Vista Road

Reno, NV 89521

Prepared by:

Rubicon Design Group, LLC

1985 Chimney Rock Trail

Reno, Nevada 89523

(775) 527-6710

January 8, 2021

CORSTORPHINE ABANDONMENT

Table of Contents

Introduction	1
Project Location	1
Project Summary	2
Impacts	Δ
Zoning Code	6
Building Envelope	6
Abandonment Findings	6
Washoe County Development Code Section 110.806.00	7

List of Figures:

Figure 1 – Vicinity Map	1
Figure 2 – Proposed Easement Abandonment	3
Figure 3 – Maintained Access Routes	5

Appendices:

Washoe County Abandonment Application Owner/Applicant Affidavit Property Tax proof of payment Title Report Legal Description 24x36 Site Plan

Introduction

This submittal includes the following request:

An application to abandon a redundant access easement on a residential parcel.

Project Location

The subject property is located 15850 Rocky Vista Road, near the southern terminus of the road. The property is reached via Toll Road and Big Smokey Drive. The APN is 017-200-49 and the parcel is a standard residential site of 1.032 acres. The parcel and all surrounding parcels are zoned Medium Density Suburban (MDS).

Figure 1 (below) depicts the project location.



Figure 1 Vicinity Map

Project Summary

The goal of the project is to abandon an easement across the southern and eastern borders of the subject parcel. This easement is not needed for access to other parcels and serves no public purpose. According to the Washoe County Engineering Department, the easements appear to have been established as part of the Federal government patent system used to convey land from government ownership to private ownership. This system included many easements that were never constructed as roadways and are not now in use. Many of these patent easements did not respect natural topography or feasible access routes. They generally ran along all sides of rectangular parcels and did not account for grades, cliffs, streams, etc. While this system had a certain efficiency in transferring land to the public, it is not consistent with the current layout of the area or with current Washoe County practice for designing access routes. It also created a large number of easements that are not needed. It has been common for many of these easements to be abandoned over the years as more logical access to a neighborhood is established.

In the words of the County Engineering Department, the easement section requested for abandonment appears to be redundant and they did not identify any reasons to retain it.

There is a public benefit to abandoning these easements in some cases. Current Washoe County grading code strictly limits grading quantities and the disturbance of steep slopes. It's possible, with the existing easements, for someone to claim a right to grade and improve roads through these areas. There are many areas where this could create conflict with the grading code and lead to extended discussion about the development potential of an area. The subject parcel, for example, includes an easement that connects to the existing Rocky Vista Road. Where the easement connects to the road there is an elevation change of roughly 8'. To grade this into a usable roadway that meets county code would require extensive regrading of both the subject parcel and the adjoining parcel to the south. This would alter the topography of both parcels and likely require retaining walls and other stabilization techniques. Such alterations to a moderately sized residential parcel seem unrealistic, especially for a redundant easement.

The total proposed abandonment area is 12,758.46 +/- square feet. All of the abandonment area is within the single parcel owned by the applicant. Please see the attached legal description documents prepared by a licensed Nevada surveyor.

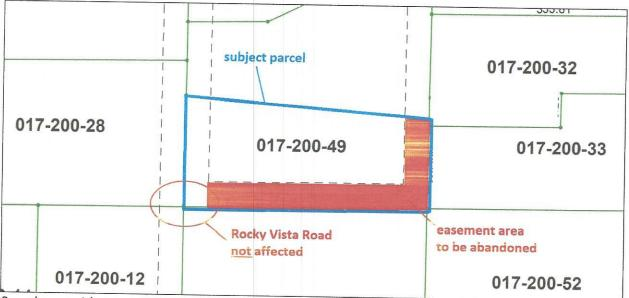
Rocky Vista Road will not be altered with this request. No County roadways will be affected with this request.

Figure 2 below shows the proposed abandonment area.

Figure 3 shows how existing access will be maintained with the approval of this request.

2

CORSTORPHINE ABANDONMENT



The exhibit below shows the proposed abandonment area.

Parcel map with notes



Aerial view of abandonment area


Figure 2 – Proposed Easement Abandonment

Impacts

There are effectively no impacts from the proposed change. No new traffic, noise, or other adverse changes will occur. The intensity of use of the area will not change and each parcel will continue to be zoned for a single-family house. No new uses will be introduced with this change.

Note that portions of this easement have been driven on in the past. These driveways are purely internal to the site and are not part of the public roadway system. Note also that the driveway on the east side of the subject parcel continues north onto the adjoining parcel. This is a remnant of a time when the two parcels were under common ownership. The parcels are no longer under common ownership and there is no need for continued access between the two parcels.

Note also that it is difficult, or perhaps impossible, for a vehicle to travel along this easement in a legal manner. This is because, while the easement connects to Rocky Vista Road, the actual driveway across the property is not located fully within the easement. To use this easement therefore, it is necessary to either use the driveway which is subject to the discretion of the owner or to attempt to drive up a small retaining wall and steep embankment at the edge of Rocky Vista Road. Given this, it seems obvious the easement is not functioning in a planned and useful manner. The photo below highlights this fact.



Rocky Vista Road in background

easement connection to Rocky Vista Road

approximate easement location

Photo of property showing easement connection to Rocky Vista Road

CORSTORPHINE ABANDONMENT

Removing this easement could therefore be considered a reduction to potential impacts to the area, by removing a travel route that is not logical and not practical.

Existing access patterns will remain functional for all parcels in the area. As demonstrated in Figure 3, no parcels rely on this easement for access. The parcel to the south is accessed directly from Rocky Vista Road. The parcels to the east are accessed from Sylvester Road and Secret Pass Road. The parcels to the north and west are accessed via Rocky Vista.



County road

driveway

Figure 3 – Maintained Access Routes

Zoning Code

The parcel in question is zoned Medium Density Suburban (MDS). The lot exceeds the minimum lot size for this zone and is a legally established parcel.

Building Envelope

Granting this request will slightly enlarge the building envelope of this property. However, the site is already developed with a single-family house and the lot is considerably rocky and has topography changes. It is not likely this request will greatly influence the development intensity of the site.

The MDS zone standards include 20-foot front and rear yard setback requirements, along with an 8-foot side yard setback requirement (Washoe County Development Code, Section 110.406.05). These standards will remain in place, as will the County standards for accessory buildings and structures.

The current property owner purchased the site in the last year. In addition to general landscaping and cleanup of the property, he is considering the best location for a garage building. The likely location for this is near the southeast corner of the site on a spot that is already graded and primarily flat. By removing the easement from this area, a garage may be added with the minimum grading disturbance to the site. With the easement in place, any new construction would be pushed onto rocky, steep areas that will require grading and possible dynamiting of bedrock. Note that no plans have been finalized at this time and no building permits have been applied for.

Abandonment Findings

Section 110.806.20 of the Washoe County Development Code includes findings that must be made by the Planning Commission in order to approve an abandonment. These findings are listed below in *italics* and are addressed in **bold face** type.

(a) Master Plan. The abandonment or vacation is consistent with the policies, action programs, standards and maps of the Master Plan and the applicable area plans;

The proposed abandonment has no impact on the goals of the Master Plan. Access to all parcels is maintained, no new parcels are being created, and the subject property will remain in a use (single family housing) that is compatible with the area.

(b) No Detriment. The abandonment or vacation does not result in a material injury to the public; and

The abandonment will have no impact on the public. The easement is not in use by the public and serves no public benefit. The existing access pattern for all parcels in the area will remain intact.

(c) Existing Easements. Existing public utility easements in the area to be abandoned or vacated can be

reasonably relocated to provide similar or enhanced service.

No public utility easements are to be abandoned. The easements in question are access easements only.

Washoe County Development Code, Section 110.806.00

Washoe County Development Code, Section 110.806 defines the procedures for processing an abandonment. This code section, in its entirety, is *included below in italics*, with **explanations/responses in bold**.

Purpose. The purpose of this article, Article 806, Vacations and Abandonments of Easements or Streets, is to provide for the vacation or abandonment of easements or streets.

Section 110.806.05 Requirements for Application. Applications for the vacation or abandonment of a street or easement owned by the County, or a government patent easement, may be initiated by the Board of County Commissioners, Planning Commission, the Director of Community Development or an owner of real property abutting an easement or public street right-of-way through an application to the Department of Community Development or as part of a tentative subdivision map application if the abandonment or vacation application is related to the tentative map proposal. If the application for the vacation or abandonment of an easement or street is included as part of a tentative subdivision application, the noticing of the tentative subdivision map application shall include a description of the street or easement to be vacated or abandoned. No application shall be processed when the information necessary to review and decide upon it is deemed to be incomplete by the Director of Community Development.

Application materials are included. The proposed easement to be abandoned is not part of a tentative subdivision application.

Section 110.806.10 Supplemental Guidelines, Standards and Criteria. In addition to the standards and findings set forth in the Development Code, the Director of Community Development may prepare supplemental guidelines for the submission of applications and minimum standards and criteria for approval of applications.

This application has addressed all applicable standards.

Section 110.806.15 Review Procedures of Planning Commission. The Planning Commission shall review applications for abandonments and vacations in accordance with the provisions of this section.

(a) General Provisions. The Planning Commission shall conduct a public hearing for the purpose of receiving evidence relative to the application. The evidence shall be reviewed to determine if the application is consistent with existing policies, standards and required findings.

The applicant will participate in the required hearing.

7

(b) Time Period for Hearing and Action. The Planning Commission shall hold a public hearing on the application for vacation or abandonment of an easement or street not less than 10 business days after the newspaper notice as required below is first published.

No action required by applicant.

(c) Notice of Planning Commission Hearing.

(1) Notice of Vacation or Abandonment, Only. Notice of a vacation or abandonment application to be heard by the Planning Commission shall be given by mailing to each owner of property abutting or connected to the proposed vacation or abandonment a notice of the proposed vacation or abandonment application through a delivery method that does not require signature of receipt of the notice by the abutting property owner, but does confirm delivery of the notice to the abutting property owner. Mailing of the notice shall occur at least 10 business days prior to the date of the Planning Commission's public hearing. Furthermore, a notice shall be published at least once in a newspaper of general circulation in the County not less than 10 business days prior to the date of the Planning Commission's public hearing.

No action required by applicant.

(2) Notice of Vacation or Abandonment Combined with Tentative Subdivision Map Application. If the vacation or abandonment application is part of a tentative subdivision map application, the notice of the proposed vacation or abandonment shall be contained in the notice for the tentative subdivision map, and each owner of property abutting or connected to the proposed vacation or abandonment shall be provided notice of the combined proposed vacation or abandonment and tentative subdivision notice pursuant to the requirements of subsection (1). Notice shall be published at least once in a newspaper of general circulation in the County pursuant to the requirements of subsection (1).

No action required by applicant.

(3) Notice of Public Utility and Community Antenna Television Company. Each public utility as defined in NRS 360.815 and each community antenna television company as defined in NRS 711.030 serving the area in which an easement or street is proposed to be abandoned shall receive a notice no later than 10 business days prior to the date of the Planning Commission's public hearing on the application. Accompanying the application shall be a request that the public utility and/or community antenna television company indicate in writing whether that entity wishes to have an easement for its purposes provided.

No action required by applicant.

(d) Action by the Planning Commission. Except as provided in Section 110.806.40, if, upon public hearing, the Planning Commission is satisfied that the public will not be materially injured by the proposed vacation, it shall order the street or easement vacated. The Planning Commission may make the order conditional, and the order becomes effective only upon the fulfillment of the conditions prescribed. Notwithstanding the final decision of the Planning Commission, if a public utility and/or community antenna television company

8

CORSTORPHINE ABANDONMENT

requests an easement for its purposes pursuant to the notice provided in subsection (c)(3), an easement in favor of the public utility and/or community antenna television company shall be provided and the County shall ensure recordation of same.

The applicant will adhere to any conditions that may be applied and agreed to at a hearing.

Section 110.806.35 Appeals to Board of County Commissioners.

(a) An appeal of the Planning Commission's decision regarding a vacation or abandonment of an easement or street may be appealed to the Board of County Commissioners following the procedure set out in WCC 110.912.20 of the Development Code.

No action required by applicant.

(b) Except as provided in Section 110.806.40, if, upon public hearing on the appeal of the Planning Commission's final action on an abandonment or vacation of an easement or street, the Board is satisfied that the public will not be materially injured by the proposed vacation, it shall order the street or easement vacated. The Board may make the order conditional, and the order becomes effective only upon the fulfillment of the conditions prescribed. The action of the Board of County Commissioners shall be final for the purposes of judicial review. Notwithstanding the final decision of the Board of County Commissioners, if a public utility and/or community antenna television company requests an easement for its purposes pursuant to the notice provided in subsection 110.806.15(c)(3), an easement in favor of the public utility and/or community antenna television company shall be provided and the County shall ensure recordation of same.

The applicant will adhere to any conditions that may be applied and agreed to at a hearing.

Section 110.806.40 Utility or Community Antenna Television Company Easement. If a public utility or community antenna television company has an easement over the property, the Planning Commission or the Board, after a hearing on the appeal of the Planning Commission final action, shall provide in its order for the continuation of that easement.

Not applicable.

Section 110.806.45 Legal Description. The applicant shall submit to the Engineering Division, a legal description for the area of the vacation or abandonment prepared by a Nevada Professional Land Surveyor, prior to publication of the order of vacation or abandonment, to the satisfaction of the Engineering Division.

Legal descriptions are included with this application.

Section 110.806.50 Recordation. The order must be recorded in the Office of the County Recorder if all the conditions of the order have been fulfilled and, upon the recordation, title to the street or easement reverts to the abutting property owners in the approximate proportion that the property was dedicated by the abutting property owners or their predecessors in interest.

The applicant will act as required in order to record documents.

Section 110.806.55 Sale of Vacated Portion. In the event of a partial vacation of a street where the vacated portion is separated from the property from which it was acquired by the unvacated portion of it, the Board may sell the vacated portion upon such terms and conditions as it deems desirable and in the best interests of the County. If the Board sells the vacated portion, it shall afford the right of first refusal to each abutting property owner as to that part of the vacated portion which abuts his/her property, but no action may be taken by the Board to force the owner to purchase the portion and that portion may not be sold to any person other than the owner if the sale would result in a complete loss of access to a street from the abutting property.

Not applicable.

Section 110.806.60 Payments. If the street was acquired by dedication from the abutting property owners or their predecessors in interest, no payment is required for title to the proportionate part of the street reverted to each abutting property owner. If the street was not acquired by dedication, the Planning Commission or Board, after a hearing on an appeal of the Planning Commission's final action, may make its order conditional upon payment by the abutting property owners for their proportionate part of the street of such consideration as the Planning Commission or Board, after a hearing on an appeal of the Planning Commission's final action, determines to be reasonable. If the Planning Commission or Board, after a hearing on an appeal of the Planning Commission's final action, determines that the vacation has a public benefit, it may apply the benefit as an offset against any determination of reasonable consideration which did not take into account the public benefit.

Not applicable.

Section 110.806.65 Light and Air. Any easement for light and air adjacent to any vacated street is vacated upon the vacation of the street.

Not applicable.

Section 110.806.70 Reservations. In any vacation or abandonment of any street or portion of it, the Planning Commission or Board, after a hearing on an appeal of the Planning Commission's final action, may reserve and except therefrom any easements, rights, or interests therein which it deems desirable for the use of the County or any public utility. The abandonment or vacation of a government patent easement pursuant to this section addresses only the County's interest in the subject easement and cannot be relied upon for purposes of clearing title to the property.

It is unlikely that the easements present any value to the County as they serve privately-owned parcels.

Section 110.806.75 Consistency with Plan. No procedures or approvals that are provided for in this article may be in contravention to the Master Plan.

This request has no impact on Master Plan policies or implementation.

Section 110.806.80 Reapplication. When an application for a vacation or abandonment of an easement or street has been denied, a subsequent application for the same easement or street right-of-way shall not be submitted for the next six (6) consecutive months commencing from the date of the final action by the Planning Commission or Board of County Commissioners, whichever is later.

No action required by applicant.

Washoe County Development Application

Your entire application is a public record. If you have a concern about releasing personal information, please contact Planning and Building staff at 775.328.6100.

Project Information Staff Assigned Case No.:				
Project Name: Corsto	rphine Aba	ndonment		
Designet	nt of redundant acc			
Project Address: 15850 Rock	y Vista Road			
Project Area (acres or square	feet): 12,758.46 +/- squ	are feet		
Project Location (with point o	f reference to major cross	s streets AND area locator):		
Rocky Vista Ro	oad, south a	of Big Smokey D	rive	
Assessor's Parcel No.(s):	Parcel Acreage:	Assessor's Parcel No.(s):	Parcel Acreage:	
017-200-49	1.032			
Indicate any previous Was Case No.(s).	hoe County approval	s associated with this applica	tion:	
The second s	F			
	nformation (attach	additional sheets if neces	sary)	
Property Owner:		Professional Consultant:		
Name: John and Carolyn Con		Name: Rubicon Design Group		
Address: 15850 Rocky Vista I	+	Address: 1985 Chimney Rock Trail		
Reno, NV	Zip: 89521	Reno, NV	Zip: 89523	
Phone: 408-482-0608	Fax:	Phone: 775-527-6710	Fax:	
Email:		Email: dwilson@rubicondesigng	roup.com	
Cell:	Other:	Cell:	Other:	
Contact Person: John Corstorphine		Contact Person: Derek Wilson		
Applicant/Developer:		Other Persons to be Contacted:		
Name: same		Name:		
Address:		Address:		
	Zip:		Zip:	
Phone: Fax:		Phone: Fax:		
Email:		Email:		
Cell:	Other:	Cell:	Other:	
Contact Person:		Contact Person:		
	For Office	Use Only		
Date Received:	Initial:	Planning Area:		
County Commission District:		Master Plan Designation(s):		
CAB(s):		Regulatory Zoning(s):		

Property Owner Affidavit

Applicant Name: JOHN L. CORSTORPHINE, JR.

The receipt of this application at the time of submittal does not guarantee the application complies with all requirements of the Washoe County Development Code, the Washoe County Master Plan or the applicable area plan, the applicable regulatory zoning, or that the application is deemed complete and will be processed.

STATE OF NEVADA

COUNTY OF WASHOE

OHN L. CORSTORPHINE JR. (please print name)

being duly sworn, depose and say that I am the owner* of the property or properties involved in this application as listed below and that the foregoing statements and answers herein contained and the information herewith submitted are in all respects complete, true, and correct to the best of my knowledge and belief. I understand that no assurance or guarantee can be given by members of Planning and Building.

(A separate Affidavit must be provided by each property owner named in the title report.)


Assessor Parcel Number(s): 017-200-49

Printed Name Signed

Address 15850 ROCKY VISTA ROAD

RENO NU 89521

(Notary Stamp)



State of perceda County of Loashoe

Subscribed and sworn to before me this 71 day of January

Notary Public in and for said county and state

My commission expires: 10

*Owner refers to the following: (Please mark appropriate box.)

- Owner
- Corporate Officer/Partner (Provide copy of record document indicating authority to sign.)
- Power of Attorney (Provide copy of Power of Attorney.)
- Owner Agent (Provide notarized letter from property owner giving legal authority to agent.)
- Property Agent (Provide copy of record document indicating authority to sign.)
- Letter from Government Agency with Stewardship

Abandonment Application Supplemental Information

(All required information may be separately attached)

1. What and where is the abandonment that is being requested?

Unused access easement located on the parcel at15850 Rocky Vista Road

2. On which map or document (please include with application) is the easement or right-of-way first referenced?

Land patent No. 025624

3. What is the proposed use for the vacated area?

Private residential use.

4. What replacement easements are proposed for any to be abandoned?

None are needed. The easement is redundant.

5. What factors exist or will be employed to prevent the proposed abandonment from resulting in significant damage or discrimination to other property in the vicinity?

The abandonment will have no impact to other property. Please see attached documentation and description.

6. Are there any restrictive covenants, recorded conditions, or deed restrictions (CC&Rs) that apply to the area subject to the abandonment request? (If so, please attach a copy.)

Yes

* NoX

IMPORTANT

NOTICE REGARDING ABANDONMENTS:

To the extent that Washoe County does not own the easements in question, it cannot abandon them. Therefore, an abandonment request is in effect a "quitclaim" by the County of whatever interest it might have in the easements in favor of the owners who applied for the abandonment. For example, if the abandonment is approved by Washoe County and recorded, it will likely affect the allowable building envelope on the property, to the benefit of the applicant. However, even if the abandonment is approved, it should not be construed as an assertion by the County of ownership over the easements in question. To the extent other property owners nearby or other entities might have any ownership interests in these easements, an approved abandonment by the County does not affect those interests and the property owners associated with this abandonment are responsible for utilizing whatever legal mechanisms are necessary to address those interests on their own.

Washoe County Planning and Building ABANDONMENT DEVELOPMENT SUPPLEMENTAL INFORMATION

December 2018

Washoe County Treasurer Tammi Davis Washon County Treasurer Prith Brix 30030 Renor NV 89520 3030 ph. (775) 326-2510 fax: (775) 326-2500 Email: taxiii washoncounty us

	Back to Acc	count Detail	Change o	f Address	Print this P	age	Pay By Check
					Please make checks		
Washo	e County Parc	el Informat	ion				payable to: WASHOE COUNTY
Parcel ID 01720049 Current Owner: CORSTORPHINE, JOHN & CAROLYN 15850 ROCKY VISTA RD RENO, NV 89521				1	t Update	TREASURER	
				21 1:38:25 AM	Mailing Address: P.O. Box 30039 Reno, NV 89520-3039 Overnight Address: 1001 E. Ninth St., Ste		
		SITUS: 15850 ROCKY VISTA RD					
axing 000	District			Geo CD:			D140 Reno, NV 89512-2845
	· ····		Legal Descript	tion			
ubdivis	ionName _UNS	PECIFIED Lo	t C Township 18	3 Range 20			
							Change of Address
Installr	ments						All requests for a mailing
eriod	Due Date	Tax Year	Tax	Penalty/Fee	Interest	Total Due	address change must be
	10 ST T T T T	1					
NST 1	8/17/2020	2020	\$0.00	\$0.00	\$0.00	\$0.00	submitted in writing,
	8/17/2020 10/5/2020	2020 2020	\$0.00 \$0.00	\$0.00	\$0.00	\$0.00	submitted in writing, including a signature (unless using the online
NST 2					\$0.00 \$0.00	\$0.00 \$0.00	including a signature
IST 2 IST 3	10/5/2020	2020	\$0.00 \$0.00 \$1,121.79	\$0.00	\$0.00	\$0.00 \$0.00 \$1,121.79	including a signature (unless using the online form). To submit your address
NST 2 NST 3	10/5/2020 1/4/2021 3/1/2021	2020 2020	\$0.00 \$0.00	\$0.00 \$0.00	\$0.00 \$0.00	\$0.00 \$0.00	including a signature (unless using the online form).
NST 2 NST 3 NST 4	10/5/2020 1/4/2021 3/1/2021 Tc	2020 2020 2020	\$0.00 \$0.00 \$1,121.79	\$0.00 \$0.00 \$0.00	\$0.00 \$0.00 \$0.00	\$0.00 \$0.00 \$1,121.79	including a signature (unless using the online form). To submit your address change online <u>click here</u> Address change request may also be faxed to:
NST 2 NST 3 NST 4	10/5/2020 1/4/2021 3/1/2021 Tc	2020 2020 2020	\$0.00 \$0.00 \$1,121.79	\$0.00 \$0.00 \$0.00	\$0.00 \$0.00 \$0.00 \$0.00	\$0.00 \$0.00 \$1,121.79	including a signature (unless using the online form). To submit your address change online <u>click here</u> Address change request may also be faxed to: (775) 328-3642
IST 2 IST 3 IST 4	10/5/2020 1/4/2021 3/1/2021 To tail	2020 2020 2020	\$0.00 \$0.00 \$1,121.79	\$0.00 \$0.00 \$0.00 \$0.00	\$0.00 \$0.00 \$0.00 \$0.00	\$0.00 \$0.00 \$1,121.79 \$1,121.79	including a signature (unless using the online form). To submit your address change online <u>click here</u> Address change request may also be faxed to: (775) 328-3642 Address change request
IST 2 IST 3 IST 4	10/5/2020 1/4/2021 3/1/2021 To tail	2020 2020 2020	\$0.00 \$0.00 \$1,121.79	\$0.00 \$0.00 \$0.00 \$0.00 Gross 1	\$0.00 \$0.00 \$0.00 \$0.00 \$0.00	\$0.00 \$0.00 \$1,121.79 \$1,121.79 Net Tax	 including a signature (unless using the online form). To submit your address change online <u>click here</u> Address change request may also be faxed to: (775) 328-3642 Address change request may also be mailed to: Washoe County Assesso
IST 2 IST 3 IST 4 Tax Def Remec State of	10/5/2020 1/4/2021 3/1/2021 To tail diation of Nevada	2020 2020 2020 otal Due:	\$0.00 \$0.00 \$1,121.79	\$0.00 \$0.00 \$0.00 \$0.00 Gross T \$2.	\$0.00 \$0.00 \$0.00 \$0.00 Fax Credit 83 \$0.00 42 \$0.00	\$0.00 \$0.00 \$1,121.79 \$1,121.79 Net Tax \$2.83	 including a signature (unless using the online form). To submit your address change online <u>click here</u> Address change request may also be faxed to: (775) 328-3642 Address change request may also be mailed to: Washoe County Assesso 1001 E 9th Street
IST 2 IST 3 IST 4 ax Def Remec State of Trucke	10/5/2020 1/4/2021 3/1/2021 To tail diation of Nevada the Meadows Fire	2020 2020 2020 otal Due:	\$0.00 \$0.00 \$1,121.79	\$0.00 \$0.00 \$0.00 \$0.00 Gross 1 \$2. \$235.	\$0.00 \$0.00 \$0.00 \$0.00 \$0.00 \$0.00 \$0.00 42 \$0.00 82 \$0.00	\$0.00 \$0.00 \$1,121.79 \$1,121.79 Net Tax \$2.83 \$235.42	 including a signature (unless using the online form). To submit your address change online <u>click here</u> Address change request may also be faxed to: (775) 328-3642 Address change request may also be mailed to: Washoe County Assesso
IST 2 IST 3 IST 4 Tax Def Remect State of Trucke Washo	10/5/2020 1/4/2021 3/1/2021 To tail diation of Nevada se Meadows Firm be County	2020 2020 2020 otal Due:	\$0.00 \$0.00 \$1,121.79	\$0.00 \$0.00 \$0.00 \$0.00 Gross 1 \$2. \$235. \$747.	\$0.00 \$0.00 \$0.00 \$0.00 \$0.00 \$0.00 \$0.00 42 \$0.00 82 \$0.00 30 \$0.00	\$0.00 \$0.00 \$1,121.79 \$1,121.79 \$1,121.79 \$1,121.79 \$1,121.79 \$1,121.79 \$1,121.79 \$1,121.79 \$1,121.79 \$1,121.79 \$1,121.79 \$1,121.79 \$1,121.79 \$1,121.79 \$1,121.79 \$1,121.79 \$1,121.79 \$1,121.79 \$1,121.79 \$1,121.79 \$1,121.79 \$1,121.79 \$1,121.79 \$1,121.79 \$1,121.79 \$1,121.79 \$1,121.79 \$1,121.79 \$1,121.79 \$1,121.79 \$1,121.79 \$1,121.79 \$1,121.79 \$1,121.79 \$1,121.79 \$1,121.79 \$1,121.79	 including a signature (unless using the online form). To submit your address change online <u>click here</u> Address change request may also be faxed to: (775) 328-3642 Address change request may also be mailed to: Washoe County Assesso 1001 E 9th Street
State of Trucke Washo Washo	10/5/2020 1/4/2021 3/1/2021 To tail diation of Nevada the Meadows Fire	2020 2020 2020 otal Due:	\$0.00 \$0.00 \$1,121.79 \$1,121.79	\$0.00 \$0.00 \$0.00 \$0.00 Gross 1 \$2. \$235. \$747. \$1,927.	\$0.00 \$0.00 \$0.00 \$0.00 \$0.00 \$0.00 42 \$0.00 82 \$0.00 30 \$0.00 65 \$0.00	\$0.00 \$0.00 \$1,121.79 \$1,121.79 \$1,121.79 Net Tax \$2.83 \$235.42 \$747.82 \$1,927.30	 including a signature (unless using the online form). To submit your address change online <u>click here</u> Address change request may also be faxed to: (775) 328-3642 Address change request may also be mailed to: Washoe County Assesso 1001 E 9th Street

Payment History						
Tax Year	Bill Number	Receipt Number	Amount Paid	Last Paid		
2020	2020485043	B20.179885	\$1,121.80	12/31/2020		
2020	2020485043	B20.84988	\$1,121.80	8/27/2020		
2020	2020485043	B20.53445	\$1,124.66	8/17/2020		

https://nv-washoe-treasurer.manatron.com/Tabs/TaxSearch/Account...IDetail.aspx?p=01720049&a=163089&b=2020485043&y=2020&t=4741222# Page 1 of 2

EXHIBIT A

LEGAL DESCRIPTION

ABANDONMENT OF A PORTION OF ACCESS EASEMENT


All that certain portion of the access easement situate within the Southwest One-Quarter (SW 1/4) of Section 34, Township Eighteen (18) North, Range Twenty (20) East, Mount Diablo Base and Meridian, Washoe County, Nevada, being more particularly described as follows:

All those portions of access easements reserved in U.S. Government Land Patent No. 025624 recorded March 24, 1960 in Book F, Page 442 of Patent Records of Washoe County, Nevada as Instrument No. 317234 along the South and East boundaries of Parcel C-1 as described in Document No. 2414582 and shown on Record of Survey No. 3714, File No. 2414584, both recorded January 14, 2000 in the Official Records of Washoe County, Nevada.

EXCEPTING THEREFROM those portions of said easement along the West boundary of said Parcel C-1.

See Exhibit A-1, attached hereto and made a part hereof.

Prepared by: Christy Corporation 1000 Kiley Parkway Sparks, Nevada 89436



Daniel A. Bigrigg P.L.S. Nevada Certificate 19716

